Hafod-yr-ynys Air Quality Management Area



Aim of today

- To provide an overview of the Hafod-yr-ynys AQMA
- To provide an update on the production of the Air Quality Action Plan / options considered
- To take advantage of the expertise here today!



Air Quality within Hafod-yr-ynys

- Commenced monitoring in 2009
- 2010 Progress Report identified Hafod-yr-ynys as an area of concern.
- 2011 Progress Report recommended that HYY proceed to a Detailed Assessment
- 2012 Detailed Assessment undertaken

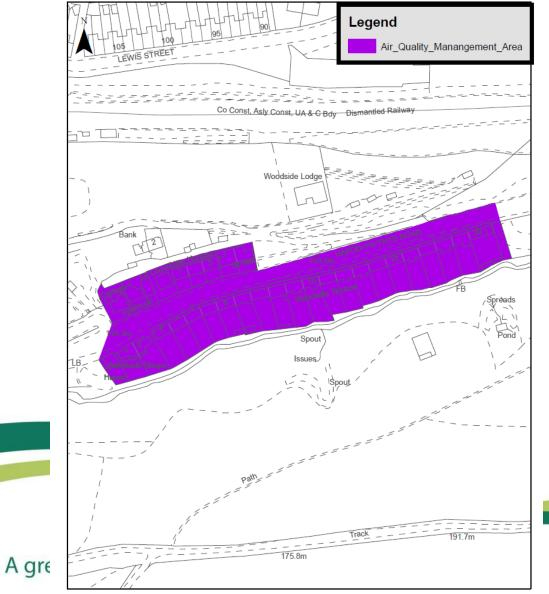


continued.....

- AQMA declared in November 2013
- 2014 Further Assessment undertaken
- 2015 Crumlin Junction Improvements undertaken
- 2016 Started producing the Air Quality Action Plan
- 2017 Consulted on AQAP



Hafod-yr-ynys Road Air Quality _{1:1,403} Management Area









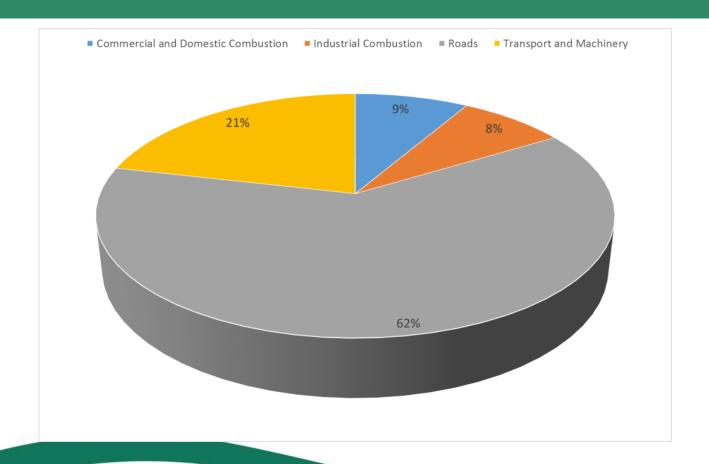


Summary of monitoring data

	2012	2013	2014	2015	2016
Continuous Monitoring Results					
Annual Average (µg/m3) (Objective Level 40 µg/m3)	98	68	68	68	69
No. of 1 hour mean exceedances (per year)	137	85	75	108	122
Annual Average (µg/m3) adjusted for façade.	71	50	50	50	51
Diffusion Tube Monitoring Results (μg/m3)					
CCBC 48 (1 Woodside Terr)	45	48	46	42	41
CCBC 50 (Top Woodside Terrace)	46	50	47	47	40
CCBC 60 (3 New Houses)	41	41	39	32	37

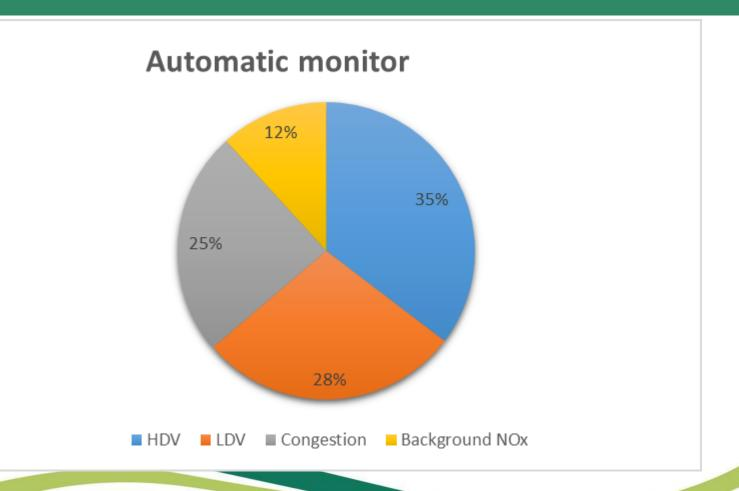


Conclusions of H-Y-Y Further Assessment





Conclusions cont....





Modelled scenarios

- Crumlin Junction Improvements
- 10% reduction in HDVs
- 20% reduction in HDVs



Crumlin Junction Improvements

- Looking at effect of proposal on queuing and congestion
- Modelled results concluded a reduction in annual mean of 23µg/m³
- Modelled result concluded the hourly average exceedances would be resolved



Hot News.....

- "Residents on 'Hell Street can taste the black soot" (The Times)
- "This road in the valleys has some of the worst air pollution levels in the UK" (The Guardian)
- "A472 Hafod-yr-ynys pollution fears for children" (BBC News)
- "Hafod-yr-ynys homes demolition plan to cut air pollution" (BBC online)



Where are we?

- July 2016 1st Steering group meeting
- Draft plan produced and taken back to Steering group meeting on 9th March 2017
- Draft plan sent to WG for initial comment 31st
 March 2017
- Consultation on draft plan June to August 2017



Options considered in the AQAP

- Bypass
- Demolition of houses
- Speed & flow management of traffic
- Low emission buses within AQMA

- Working with local businesses / schools to raise profile of AQ and encourage green travel planning
- Improvements to cycling and walking networks



Where next?

- Amended AQAP to reflect consultees comments and will be resubmitted to WG
- Deploying further monitoring and undertaking traffic surveys to better inform the AQ model
- Will use this traffic and AQ data to inform future feasibility studies



A few thoughts.....

- Action Planning for small scale areas is very difficult and it often cause displacement elsewhere in the locality
- Needs to be more done at a national level top down approach
- Fundingmajor issue!
- Process can become stagnant



If asked to join the AURN....







